Hydrogeologie

Introduction

Jakob Wilk Institute of Earth and Environmental Science



Jakob Wilk - jakob.wilk@geologie.uni-freiburg.de

Institute of Earth and Environmental Sciences

Room: 01 008

Institut für Geo- und Umweltnaturwissenschaften



hergarten.at/20S/Geophysics

Geophysics Lab

Introduction

Further Reading

Books/Main Fields of Geophysics

- Reynolds (2011): An Introduction to Applied and Environmental Geophysics. Wiley-Blackwell.
- Telford, Geldard and Sheriff (2010): Applied Geophysics. Cambridge University Press.
- Burger, Sheehan and Jones (2006): Introduction to Applied Geophysics. Norton & Company.

MATLAB Recipes

• Traut (2010): Matlab Recipes for Earth Sciences. Springer.

Additional scripts

• *Seismology:* Fundamentals of Ray Tracing by Rick Aster (2011) <u>http://www.ees.nmt.edu/outside/courses/GEOP523/Docs/rays.pdf</u>

Introduction

Course structure

	Montag Vorlesung	Dienstag Vorlesung /Übung	Mittwoch Übung/ Gelände	Donnerstag Auswertung Gelände/ Vorlesung	Freitag Klausur
9:00 12:00	Einführung Geophysik - Messgrößen - Methodenübersicht Bodenradar Teil 1 - Grundlagen - Elektromagnetische Wellen	Geoelektrik Teil 1 - Elektrisches Potenzial - 4-Punkt Anordnung - Protentialfeld - Multi-Elektroden Anordnung	Übung Geoelektrik	Seismik - Seimik und Seismology - Seismische Wellen - Reflektions- und Refraktions Seismik - Analyse von Laufzeitdiagrammen	ILIAS Kurztest Seismik Break
Break					Auswertung
13:00 15:00	Bodenradar Teil 2 - Messanordnung - Anwendung	Geoelektrik Teil 2 - Wiederstandsbestimmung Übung Geoelektrik	Gelände Geoelektrik	Übung Seismik	Geländeübung
Afternoon	Selbstudium ILIAS	ILIAS Kurztest Bodenradar	ILIAS Kurztest Geoelektrik	Selbstudium ILIAS	

Component

- 3 short tests (Tuesday, Wednesday, Friday)
- 2 assignment sheets, 1 group report (due to 21st February)

Contribution

40	%
60	%

Basic Terms

Disciplines of Geophysics

Investigation of the physical properties and processes related to the earth:

Solid earth: General geophysics

Hydrosphere: Oceanography, hydrology

Atmosphere: Meteorology, aeronomy

Geophysical Methods

Exploration of the subsurface (from the surface to the core) by measuring fields (e.g., gravity field, magnetic field)

- at the surface,
- in boreholes or
- from air.

Basic Terms

Inversion

- Geophysical measurements provide only indirect information on the subsurface properties.
- Inversion is the construction of a subsurface model from properties (fields) measured at the surface, in boreholes or from airborne systems.

Active and Passive Methods

Passive methods measure and analyze fields which are naturally supplied by the earth and their modification by the subsurface structure.

Active methods generate fields themselves and analyze their modification by the subsurface structure.

Basic Terms

Applied Geophysics

Application of geophysical methods in areas of relevance outside geophysical fundamental research, e.g.,

- exploration of resources
- groundwater
- residual waste
- archaeology
- mass movements

Types of Fields

Classification according to the Number of Field Components

Classification according to the number of field components:

Scalar fields, e. g., temperature, pressure

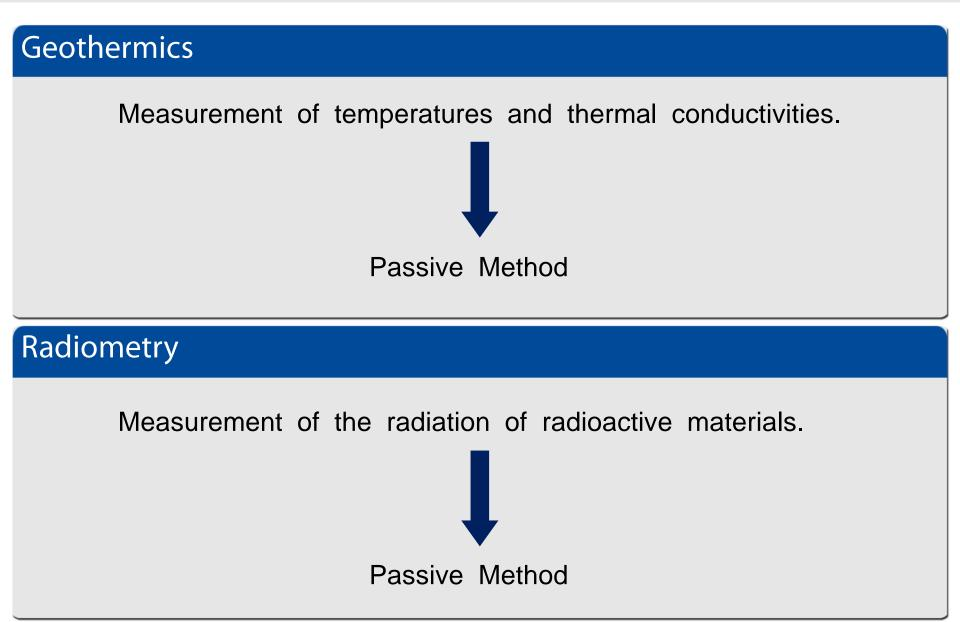
Vector fields, e. g., gravity, electric field, magnetic field

Classification according to the Type of "Propagation"

Potential fields, e. g., gravity, described by elliptic differential equations.

Diffusive fields, e. g., temperature, described by parabolic differential equations.

Wavefields, e. g., seismic waves, described by hyperbolic differential equations.



Geomagnetics


Measurement of the earth's magnetic field and its modification by the subsurface structure.



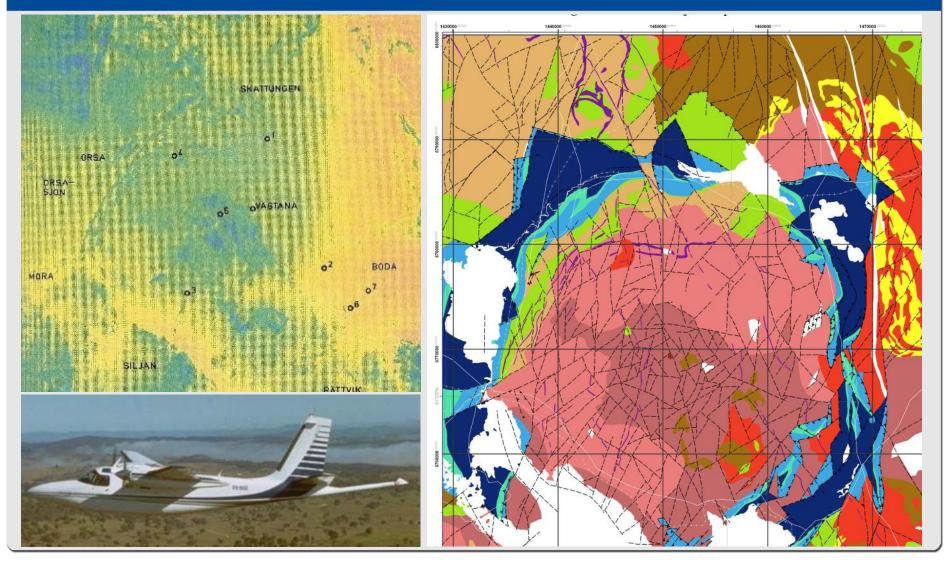
Passive Method

- Target property: magnetic susceptibility
- Prospection and exploration of ore deposits
- Detection of residual waste
- Support of geological mapping
- Application is in principle simple, but is often disturbed by temporal variations of the earth's magnetic field.

Geomagnetics

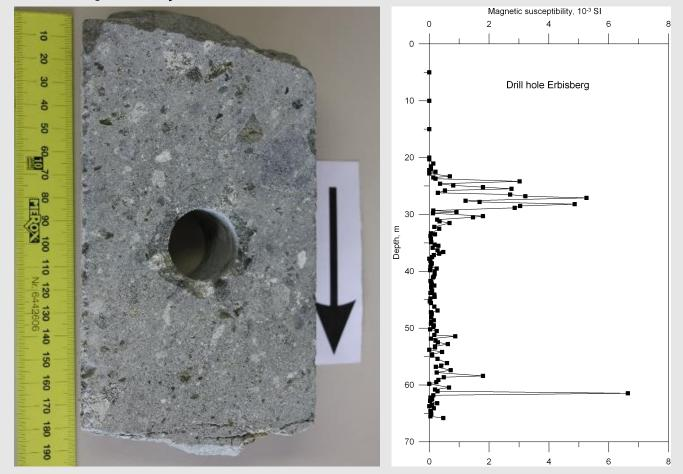


Aeromagnetics



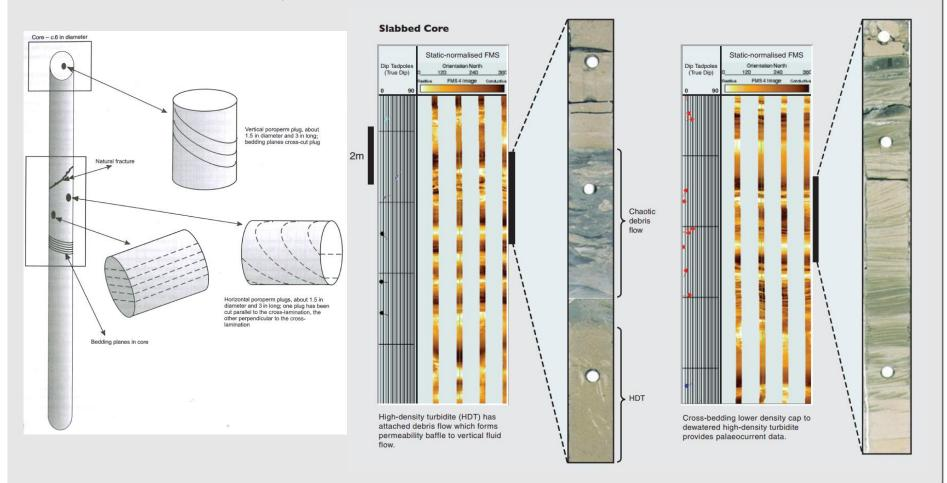
Geomagnetics

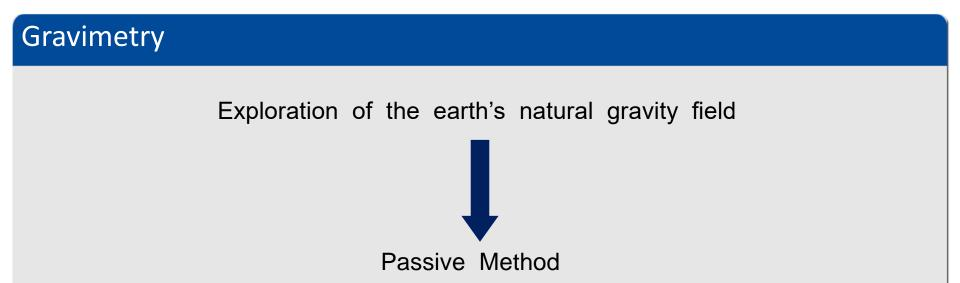
• Magnetic susceptibility - as non in-situ method



Geomagnetics

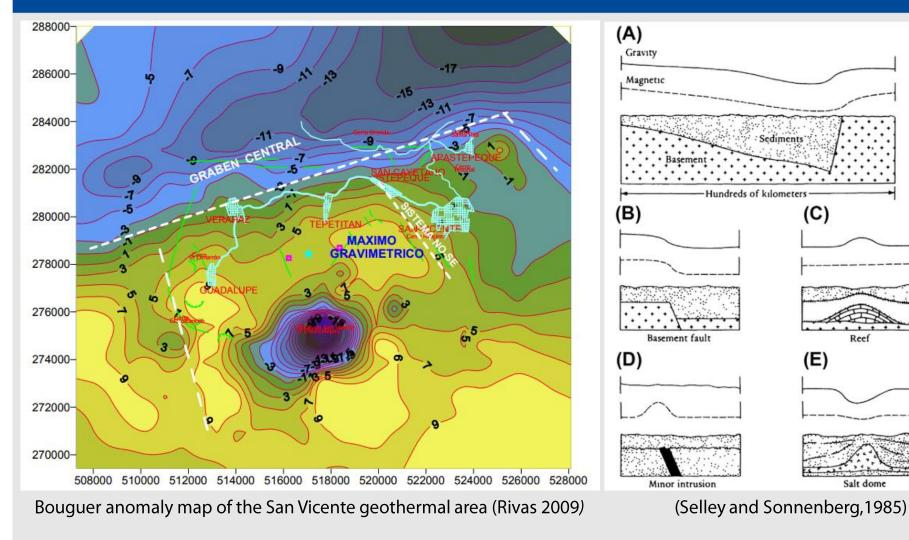
• Magnetic susceptibility - as non in-situ method





- Detection of excess mass of mass deficits in the subsurface.
- Very important for the exploration of resources (mainly heavy ores) and for investigating the deeper interior of the earth.
- Also very important in geodesy, e.g., the geoid or changes in surface elevation through time.
- Also suitable for the investigation of large-scale groundwater phenomena.

Gravimetry



Reef

Salt dome

Seismology and Seismics

Propagation of mechanic waves in the subsurface Seismology: Theory of wave propagation, exploration of the earth's interior with the help of seismic waves originating from earthquakes.



- · Has provided the majority of our knowledge in the earth's interior.
- Rather fundamental research than applied geophysics.

Seismics: Exploration of the subsurface by means of artificial seismic waves (hammer stroke, weight dropping, explosives, vibration)



Seismics

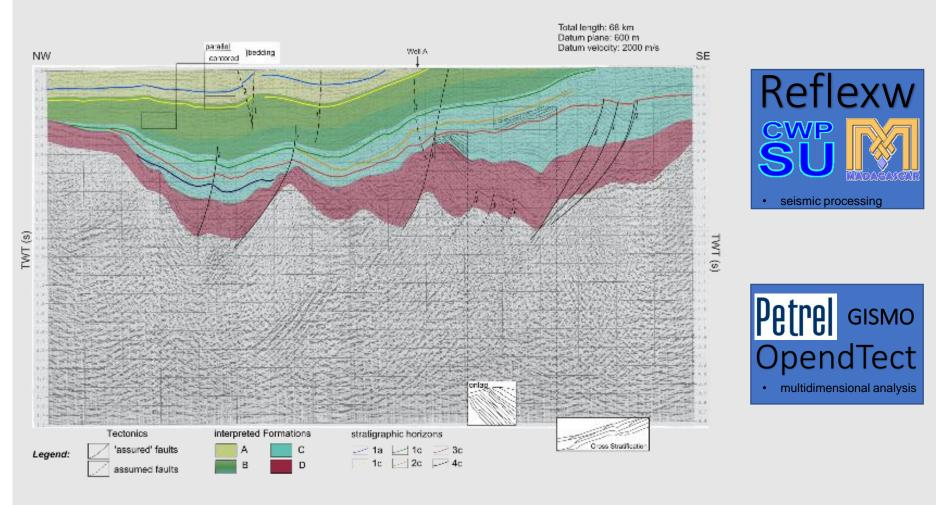


alternatives – Weight drop (thumper), Dinoseis (explosion of propan-air mixture), Geoflex (explosive cable), earth-temperer

Vibroseis (source: Wikipedia)

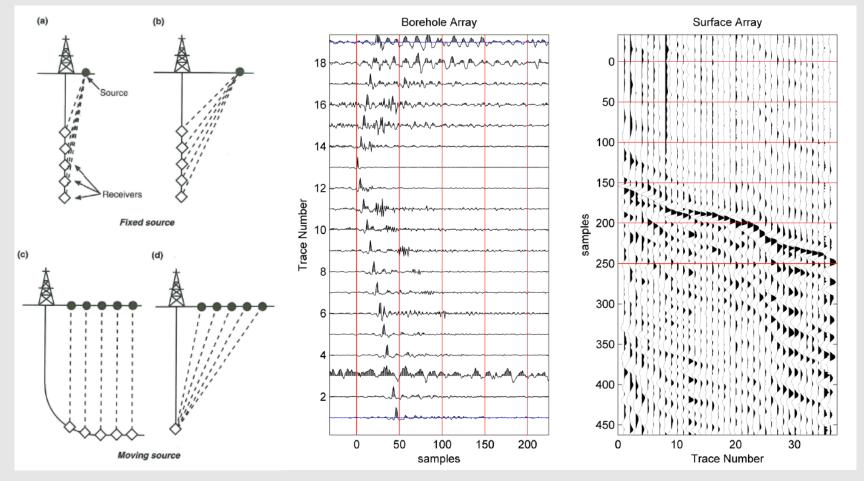


Seismics



Seismics

• **Sonic Log** - Vertical Seismic Profiling (VSP)



Electromagnetic Methods

Interaction of time-dependent electric and magnetic fields:

Low frequencies: Electromagnetic induction High frequencies: Electromagnetic waves

Touchless field generation and reception by conductor loops, coils or antennas is possible

Particularly useful for airborne systems.

Frequency-domain methods: Long, sine-shaped signals

Time-domain methods: Short pulses

Electromagnetic Methods

Very low frequency (VLF) method: Uses electromagnetic waves of existing powerful radio transmitters.

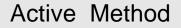
Passive (or parasitical?) Method

Magnetotellurics: Simultaneous measurement of electric and magnetic fields. Analyze the reaction of the electric field to changes in the earth's magnetic field.



Electromagnetic Methods

Ground-Penetrating Radar (GPR): Submits pulses of electromagnetic waves in the microwave band (about 1GHz) and records waves reflected at discontinuities.



- High spatial resolution for the price of low penetration depth.
- Detects discontinuities in solids as well as sudden changes in water saturation.
- Main applications: Residual waste, ground investigation, archaeology, detection of land mines, groundwater exploration.

Geoelectrics

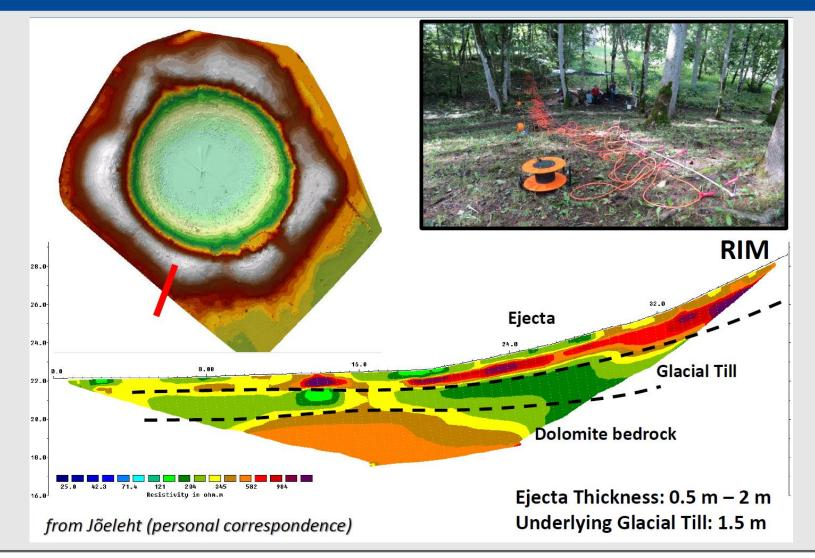
DC geoelectrics (resistivity methods): Current is transmitted through the subsurface, and differences in the electric potential (voltage) are measured.



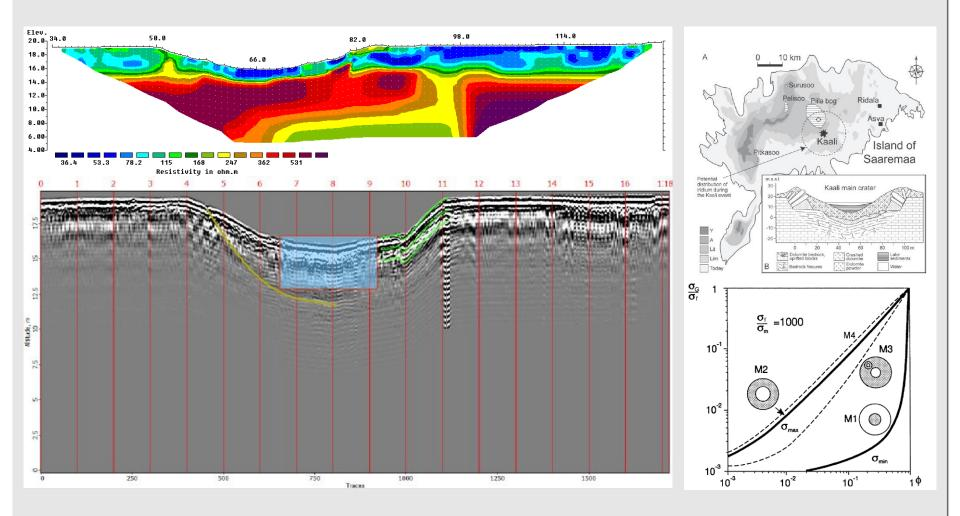
- Target property: Electrical conductivity or resistivity
- Conduction in porous media is governed by electrolytes in the porewater.

Perhaps the most important geophysical method in subsurface hydrology.

ERT Survey



Comparison of GPR and ERT Profiles



Geoelectrics

Induced polarization (IP): Measure the effect of switching the current on and off.

Active Method Sensitive to the presence of some ores and clay minerals.

Spontaneous potential (self-potential, SP) method: Measurement of naturally occurring electric potential differences.


Passive Method

Exploration of ore and graphite deposits and residual waste.

Geoelectrics

Schlumberger 2017


• Electric Resistivity / Induction Logs FMI / FMs (Formation MicroImager/Scanner)






Oriented Whole Core







🕨 bedding 🏾 🔪 sealed fractures 🛸 open fractures

Geoelectrics

• Electric Resistivity / Induction Logs FMI / FMs (Formation MicroImager/Scanner)

